## NORTHUMBERLAND COUNTY COUNCIL TRAFFIC REGULATION ORDER

(Ref: TRO\_010\_18)

Northumberland County Council

North Northumberland (Southern) Area (Parking Places)

Composite Order 2011

Amendment No 18 Order 2022

Made: 15th March 2022

Coming into Force: 1st April 2022

Northumberland County Council (hereinafter referred to as "the Council") in exercise of their powers under Sections 1, 2, 4, 32, 35, 45, 46 and Part IV of Schedule 9 of the Road Traffic Regulation Act 1984 ("the Act of 1984"), and after consulting with the Chief Officer of Police in accordance with Part III of Schedule 9 to the Act of 1984 and of all other enabling powers hereby make the following Order:-

#### **Commencement and Citation**

This Order shall come into operation on the 1<sup>st</sup> April 2022 and may be cited as "Northumberland County Council North Northumberland (Southern) Area (Parking Places) Composite Order 2011 - Amendment No 18 Order 2022".

#### In the Order:-

"Order" means "Northumberland County Council North Northumberland (Southern) Area (Parking Places) Composite Order 2011".

"Amendment Order" means "Northumberland County Council North Northumberland (Southern) Area (Parking Places) Composite Order 2011- Amendment No 18 Order 2022".

The Interpretation Act 1978 shall apply to this Order as it applies to an Act of Parliament.

### **Provisions**

The following provisions set out below and in The Schedule to this Amendment Order shall be additions to, deletions from, or substitutions in the restrictions in the Order:

### (A) Additions

to Schedule 1 - Resident Permit Holders Parking Places (Referenced in this Amendment Order as: First Schedule - ADDITIONS)

### (B) Deletions

None

### (C) Substitutions

None

THE COMMON SEAL OF NORTHUMBERLAND COUNTY COUNCIL was hereunto affixed this 15th day of March 2022 in the presence of:-



M. Willcool. **Duly Authorised Officer** 

Seal Number: 24009

### THE SCHEDULE

# ADDITIONS – Northumberland County Council North Northumberland (Southern) Area (Parking Places) Composite Order 2011 - Amendment No 18 Order 2022 TRO\_010\_18

### Addition - Schedule 1 - Resident Permit Holders Parking Places

Ref No	Town	Street	Side	Description	Permitted	Special	Zone
					Hours	Manner	
						of	
						Standing	
010_18_8257	MORPETH	KINGS	Both	For its entire	R14	N/A	M10
		AVENUE		length			
010_18_8258	MORPETH	DE	Both	For its entire	R14	N/A	M10
		MERLEY		length			
		ROAD					

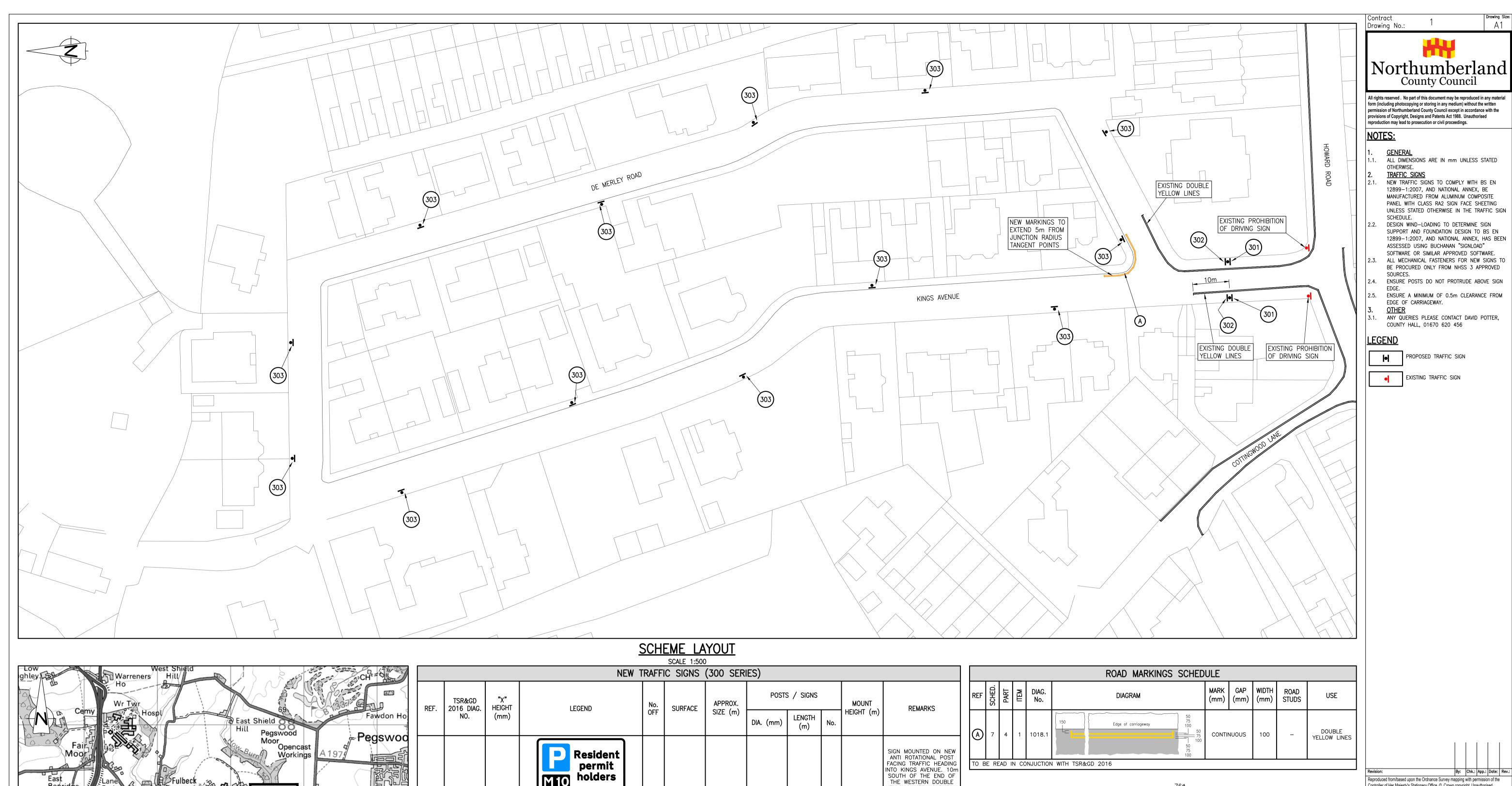
### ROAD TRAFFIC REGULATION ACT 1984 NORTHUMBERLAND COUNTY COUNCIL

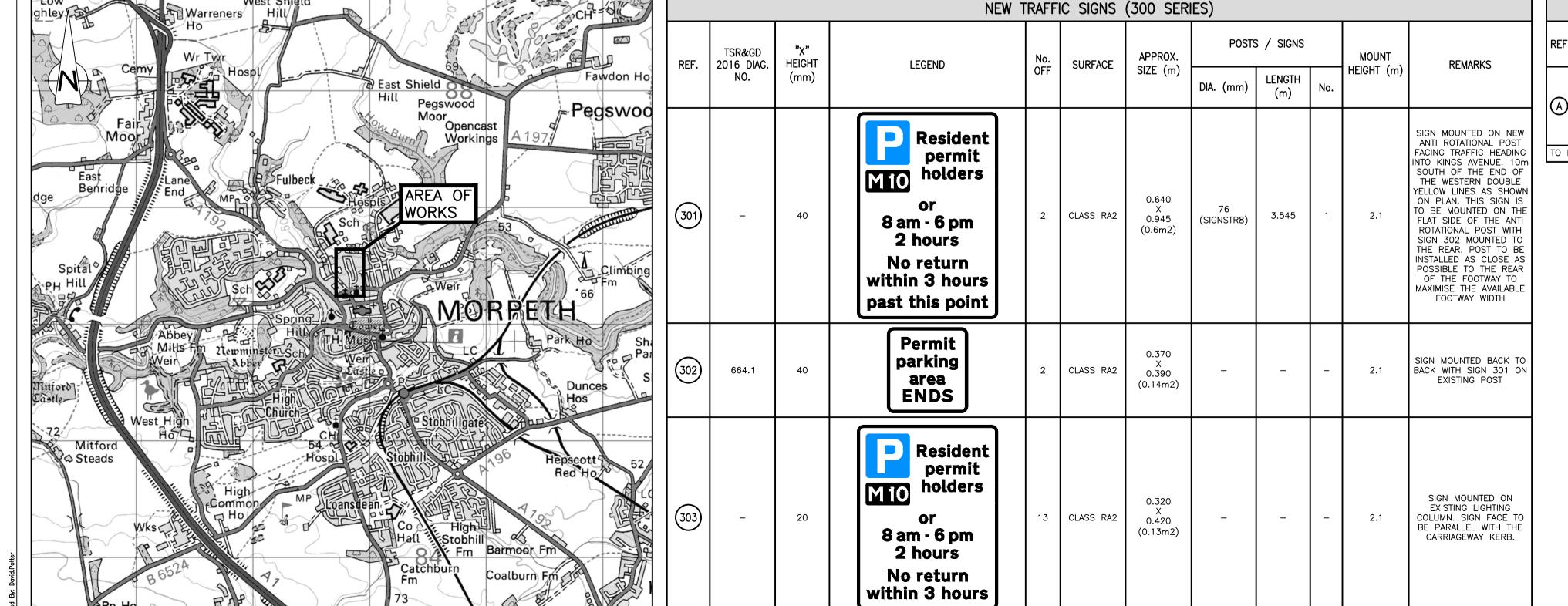
## NORTH NORTHUMBERLAND (SOUTHERN) AREA (PARKING PLACES) COMPOSITE ORDER 2011 AMENDMENT NO 18 ORDER 2022

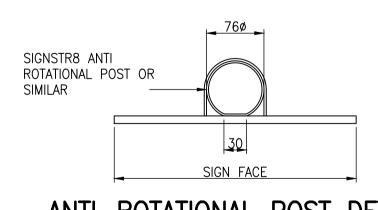
### STATEMENT OF THE COUNCIL'S REASONS FOR MAKING THE ORDER

This Order has been considered necessary to address highway safety concerns, primarily caused by indiscriminate parking on Kings Avenue and De Merley Road in Morpeth in the County of Northumberland.

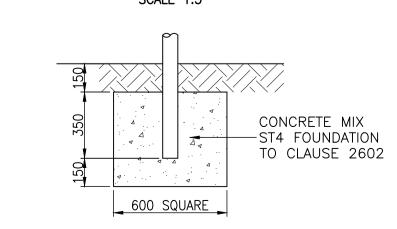
The Experimental Order scheme has been a success with both residents and the Councillor fully supporting this Order.







## ANTI-ROTATIONAL POST DETAIL SCALE 1:5



SIGN POST FOUNDATION DETAIL

DESIGN WIND-LOADING TO DETERMINE SIGN SUPPORT AND FOUNDATION DESIGN TO BS EN 12899-1:2007, AND NATIONAL ANNEX, HAS BEEN ASSESSED USING BUCHANAN "SIGNLOAD" SOFTWARE OR SIMILAR APPROVED SOFTWARE. 2.3. ALL MECHANICAL FASTENERS FOR NEW SIGNS TO BE PROCURED ONLY FROM NHSS 3 APPROVED

2.4. ENSURE POSTS DO NOT PROTRUDE ABOVE SIGN

ENSURE A MINIMUM OF 0.5m CLEARANCE FROM EDGE OF CARRIAGEWAY.

ANY QUERIES PLEASE CONTACT DAVID POTTER, COUNTY HALL, 01670 620 456

PROPOSED TRAFFIC SIGN

EXISTING TRAFFIC SIGN

Reproduced from/based upon the Ordnance Survey mapping with permission of the Controller of Her Majesty's Stationery Office. © Crown copyright. Unauthorised reproduction infringes Crown copyright and may lead to prosecution or civil proceedings NORTHUMBERLAND COUNTY COUNCIL - O.S. License No.100049048 (2009)

### CONTRACT

NORTHUMBERLAND COUNTY COUNCIL COUNTY HALL, MORPETH NORTHUMBERLAND, NE61 2EF

TRAFFIC CALMING (PROPOSED RESIDENT PARKING ZONE) KING'S AVE AND DE MERLEY ROAD, MORPETH

SCHEME LAYOUT

Scale(s): AS SHOWN



**Technical Services** DPO 28/02/20 SEF

HO196679/00/U6106/10/01 HO196679

File Path: S:\Highways\PROJECT\19\HO Members Schemes\HO196679 - Kings Ave & De Merley Rd, Morpeth\Drawings\Contract\HO196679-00-U6106-10-01\_REV- - Scheme Layout