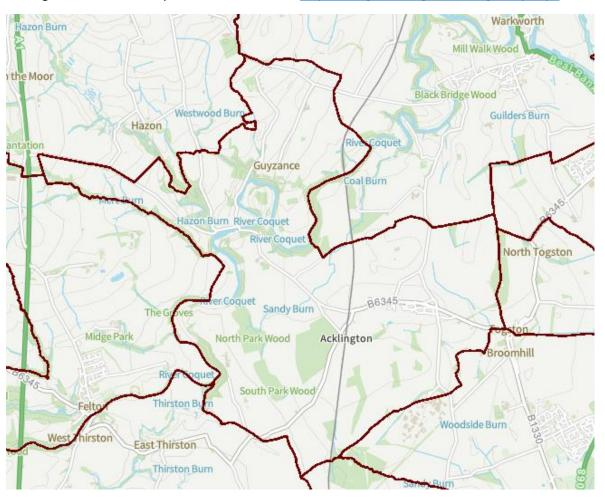
Topic Paper 4: Biodiversity, Woodland and Wildlife

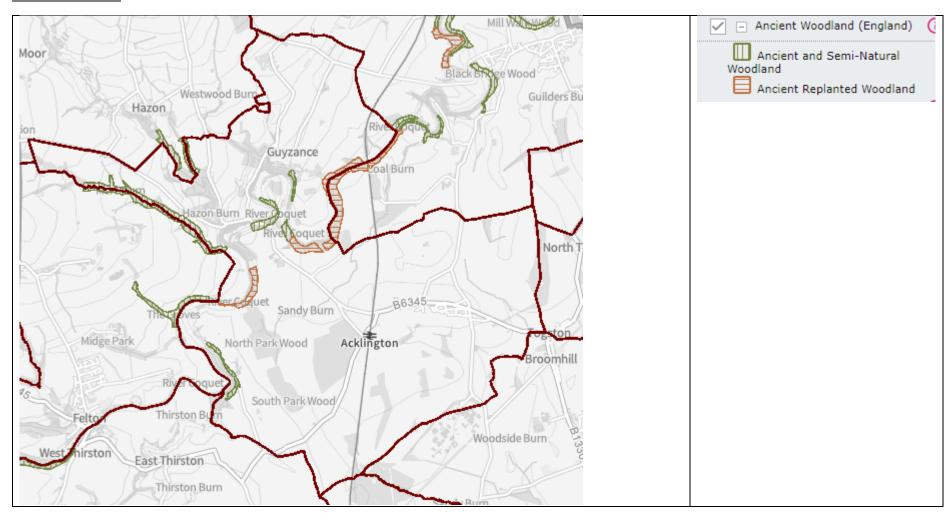
This topic paper seeks to map the areas of woodland that are proposed for protection in the Acklington Neighbourhood Plan.

## **Acklington Parish Woodland**

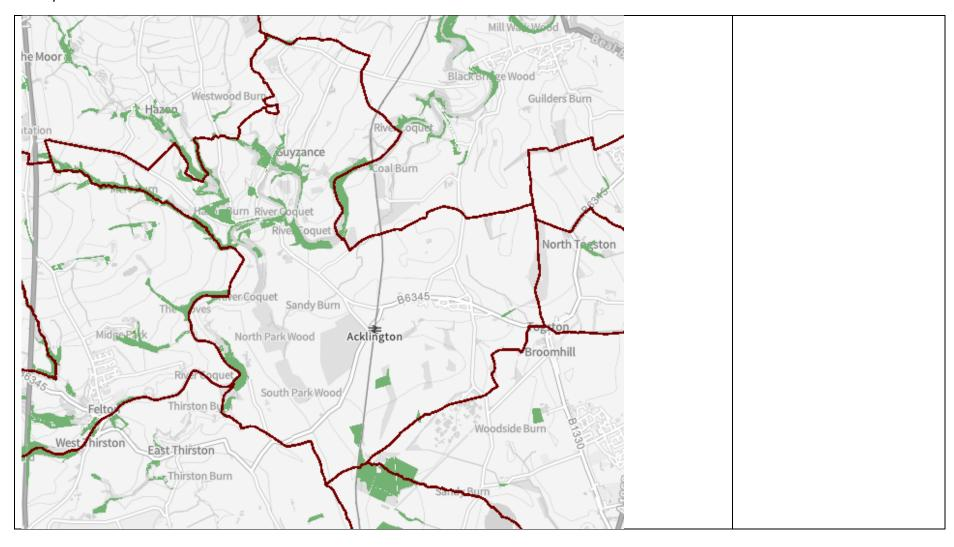
Acklington Parish Base Map - All data taken from <a href="https://magic.defra.gov.uk/MagicMap.aspx">https://magic.defra.gov.uk/MagicMap.aspx</a>



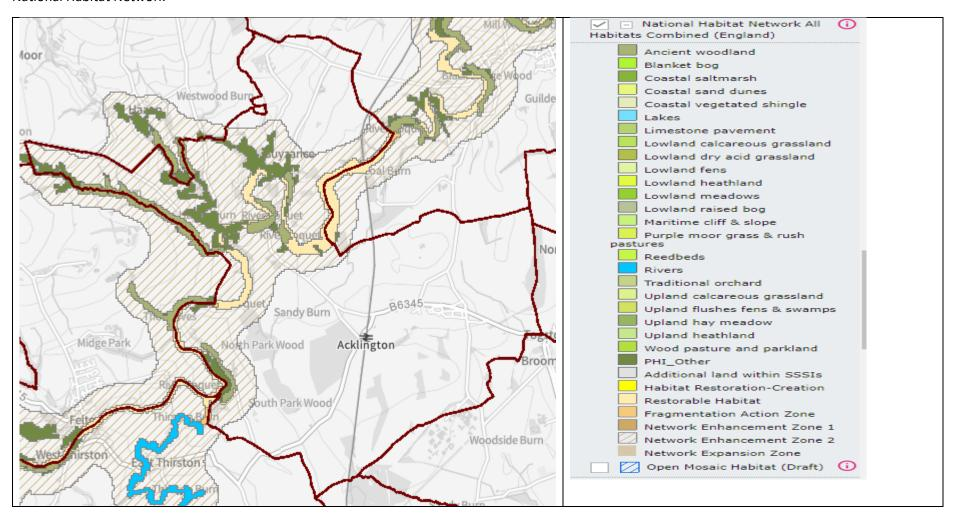
## **Ancient woodland**



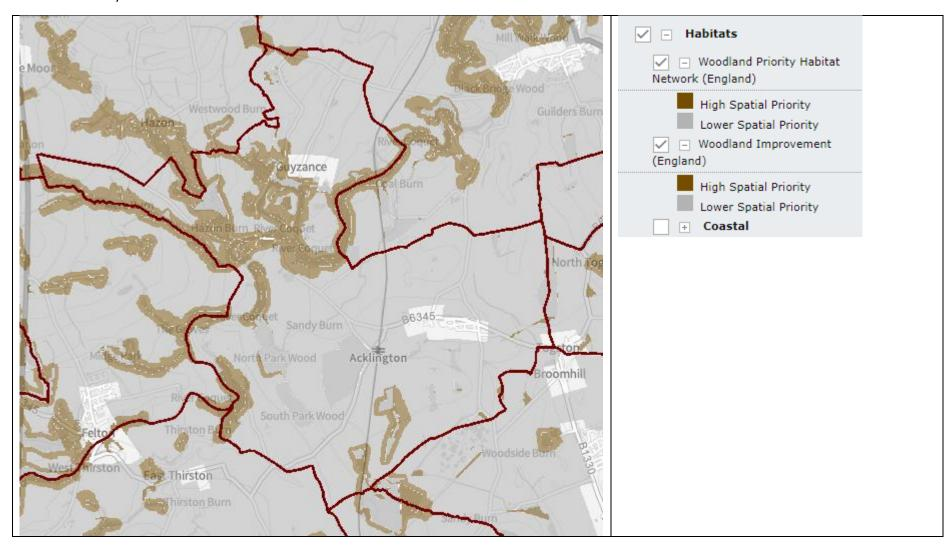
# Priority Habitat Deciduous Woodland



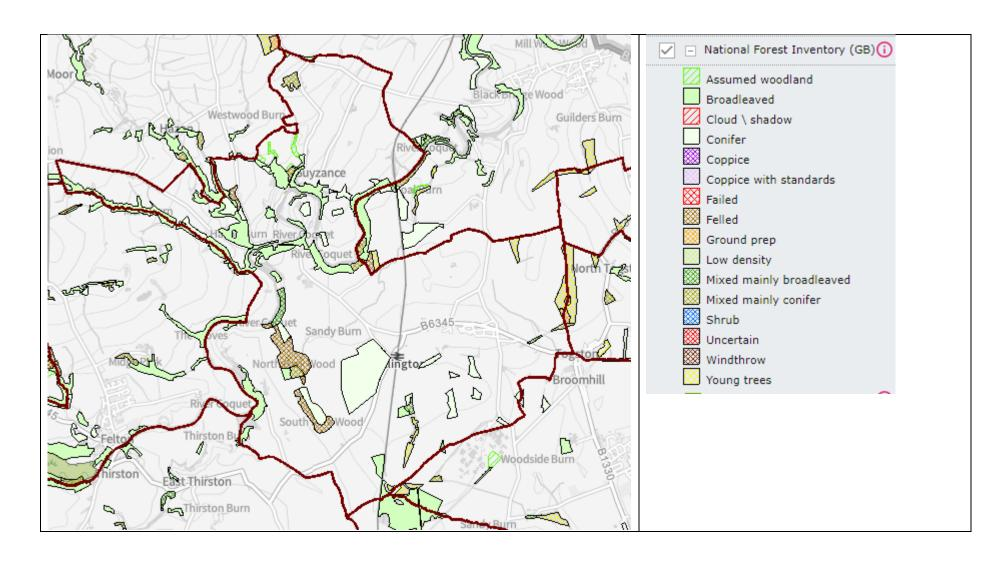
#### National Habitat Network



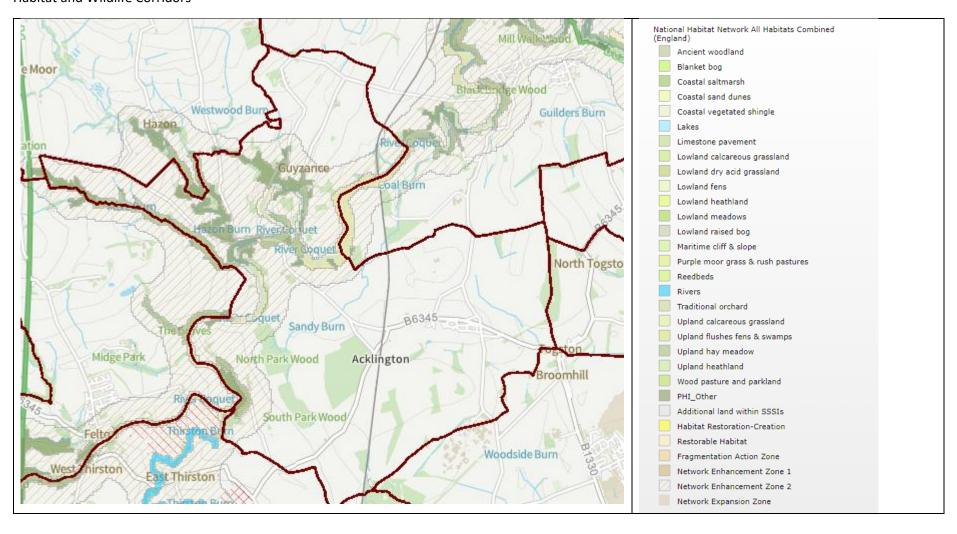
# **Woodland Priority Habitat**



## National Forest Inventory



#### Habitat and Wildlife Corridors



# Sites of Special Scientific Interest

