

Welcome to Hadian's Wall Country a UNESCO World Heritage Site. Truly immerse yourself in the history and heritage of the area by exploring by bus and on foot. Plus, spending just one day without your car can help to look after this area of national heritage.

the confines of your car behind and truly "walk in the footsteps of the Romans". So, find your independent spirit and let the journey become part of your adventure.

op Tips, Accon

The website www.hadrianswallcountry.co.uk is a ealth of information about the local area

Visitor Information at the Sill National Landscape Discovery Centre

and things to see and do.

It is important to be warm, comfortable and dry when out exploring so make sure you have the appropriate kit and plenty of layers

Nexus Live Travel M

Visit www.Nexus.org.uk for timetables ticket information and everything you need to know about bus travel in the North East. You can even use the live travel map to see which buses run from your nearest bus stop and to plan your

Traveline is a great source of information whilst you are out and about. txt 84268 www.traveline.info 0871 200 22 33

For information on places to stay visit Northumberland Tourism's website at www.visitnorthumberland.com

This traveller's guide is designed to help you leave

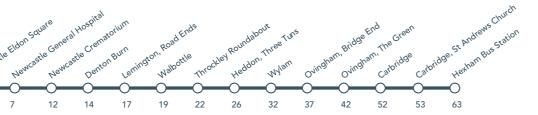
Newcastle - Hexham - Carlisle

Arriva & Stagecoach www.arrivabus.co.uk/north-east Newcastle - Corbridge - Hexham www.arrivabus.co.uk/north-eas

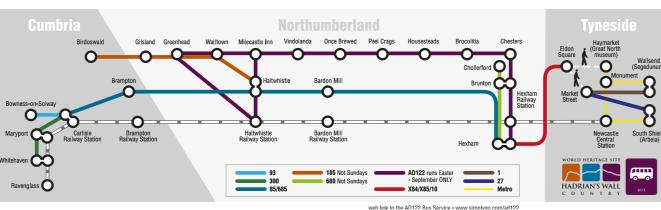
Both 685 and X85 AD122 Hexham - Chesters - Housesteads - The Sill - Walltown - Haltwhistle



Newcastle - Wylam - Corbridge - Hexham Go North East www.gonortheast.co.uk Tynedale Expres



HADRIAN'S WALL: BUS ROUTES





AD122 Plus Tickets

Discover Hadrian's Wall from anywhere on the Go North East bus network, with unlimited travel on all Go North East Buses including the AD122 Hadrian's Wall Bus.

	Adult	Child	Student	Family
1 Day Ticket	£16.00	£8.00	£13.00	£33.00
3 Day Ticket	£32.00	£16.00	£26.00	£66.00

Concessionary bus pass holders (issued in England) travel free on all journeys after 9:30am on weekdays and all day at weekends of Bank Holidays.

Child tickets are available for all under 16's. Student tickets are available on production of a valid NUS or Internationa Student ID Card. Family tickets are valid for two adults and up to three children travelling together and must include at least one adult and one child.

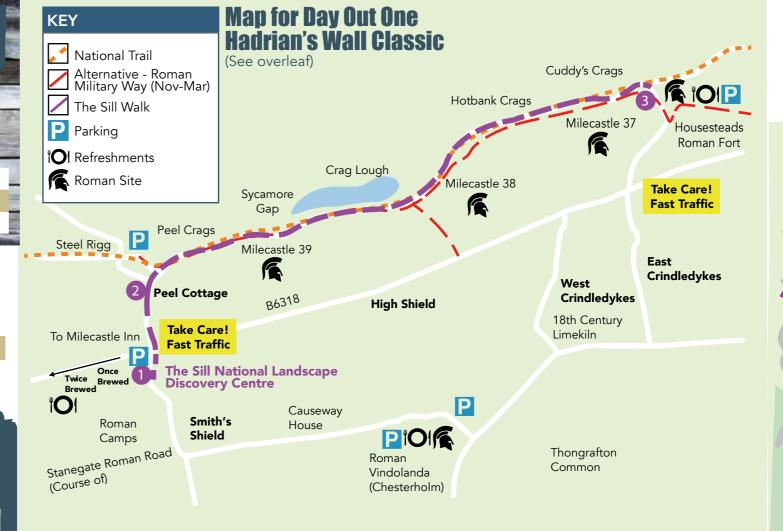
Approx

10%off

When you Travel by Bus Present your valid AD122 bus ticket at the following attractions for 10% off standard entry.

- Roman Vindolanda
- Roman Army Museum Housesteads Roman Fort
- Chesters Roman Fort

Not valid with any other offer.



1) Leaving the Sill, cross the B6318 and walk along the path towards Steel Rigg.

the gate signed for

Housesteads.

3) Continue along the trail in an easterly direction, past Sycamore Gap to Housesteads Roman Fort and Museum, one of the most well knownof the Hadrian's Wall

sites (www.english-heritage.org. uk/housesteads).

Show your valid busticket at Housesteads for 10% off entry. 4) Catch the AD122 bus from Housesteads back to The Sill National Landscape Discovery Centre. If you have more time, why not go on to Roman Vindolanda, another amazing Roman fort with live excavations and museum, www.vindolanda.com

Northumberland Northumberland County Council

In this guide



http://tinyurl.com/y7g4wpyq and let us know what you thought about our Traveller's Guide for your chance to win. For full terms and conditions visit http://tinyurl.com/y7g4wpyq



at http://tinyurl.com/y7g4wpyq



The route takes you along the iconic central section of Hadrian's Wall. Starting from The Sill National Landscape Discovery Centre (www. thesill.org.uk), this walk takes you via Steel along to Sycamore Gap and then on to Housesteads Roman Fort, where you can catch the AD122 bus back again. Refreshments are available at The Sill, the Twice Brewed Inn and at Housesteads.

Housesteads to The Sill National Landscape **Discovery Centre by Bus**

OS map: OS Explorer Map OL43

















The walk crosses the railway line so please take care!

The pretty village of Corbridge was once a supply

base for Roman Civilians and soldiers. You can

discover many Roman treasures uncovered with

the Corbridge Hoard at the local museum.

and experience a time-capsule of Roman life.

reclaimed from the Roman town of Corstopitum

In fact many of the houses here are built with stone

You can view the remains of this ancient Roman Site

Today, you can still walk through the town's streets

1. From Corbridge head out of town towards the Train station, crossing the bridge over the River Tyne. Just after the bridge, turn right through a metal gate and follow the path along the river flood bank. At the end of the bank drop down and, with the wall on your left, follow it round to continue alongside the


2. Turn right at the main road, cross the bridge and immediately turn left onto a track. Follow this track as it bears right between some houses and continues to a junction with a

Devils Water over the railway line to Dilston.

on the right, and follow the lane towards Dilston Park. Crossing over the farm access track, continue along a fenced, wooded path which rises towards Park Wood. Once in the wood, the path bears right then continues to a junction of paths.

4. Keeping straight ahead, the path widens to a track and passes Dukes House on the left. Once past all the buildings, the wood on the right opens to a field. Continuing along the track, tuen right along the path down the edge of the field and straight into Halfmile Wood. At the bottom of the bank, the path bears left and continues gradually down, keeping left at a junction before joining Delegate Lane.

5. Turn left, follow the lane and turn right down Gallows Bank and then Eastgate into Hexham. Follow signs for Hexham General Hospital and the Bus Station (opposite), where you can catch the regular X84 back to Corbridae.



X84

REGULARLY

& arriva

STAGECOACH



On this walk you follow the beautiful Haltwhistle Burn seeing evidence of Haltwhistle's industrial past. You climb out of the Burn for views towards the Wall, walk past Roman remains before climbing further over moorland to fine views of the Tyne valley.

- 1. From the 'Centre of Britain' sign walk through the archway opposite and into the supermarket car park.
- 2. Turn right out of car park entrance uphill for 200 yards to Fairfield housing estate.
- 3. Take immediate left after Fairfield marked to Haltwhistle Burn (sign fixed to wall).
- 4. Go through metal kissing gate, passing playing field to reach a second gate.
- 5. Descend steps to footbridge and follow burn-side path to old brickworks.

- 6. Continue until you reach the military road, turning right (take care when crossing road), then soon after follow the path signed for Cawfields.
- 7. From Cawfields Quarry car park follow Hadrian's Wall Path National Trail east for
- 8. At Caw Gap turn right along the road and take the second footpath, signed for Milecastle Inn 1 /2 mile.
- 9. Tuck into some traditional pub grub whilst you wait for the bus back to



Milecastle Inn to Haltwistle by bus











